

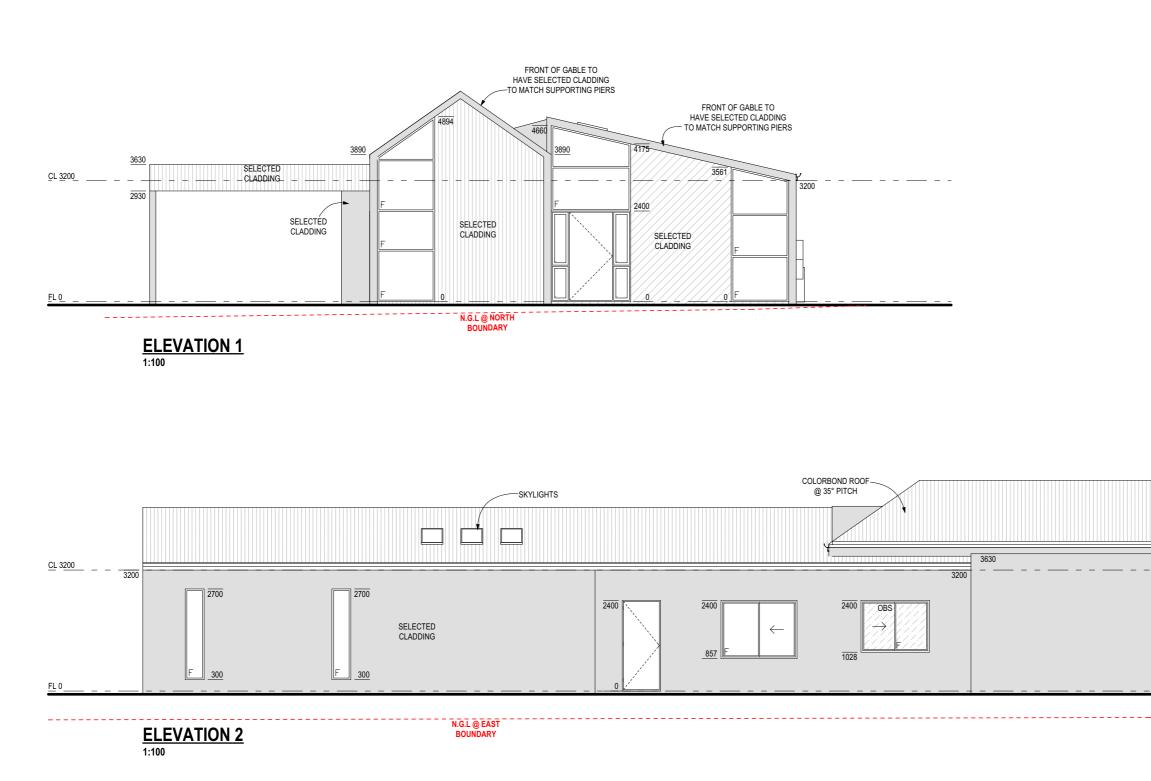


CEILING HEIGHT 3.2m HIGH U.N.O

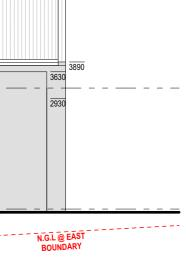
CLIENT NOTE: - DRAWINGS ARE SUBJECT TO CHANGE PENDING STRUCTURAL CERTIFICATION, COUNCIL REQUIREMENTS, DEVELOPER'S COVENANTS, & BUILDING CODES. FINAL WORKING DRAWINGS MAY VARY FROM THESE DRAWINGS

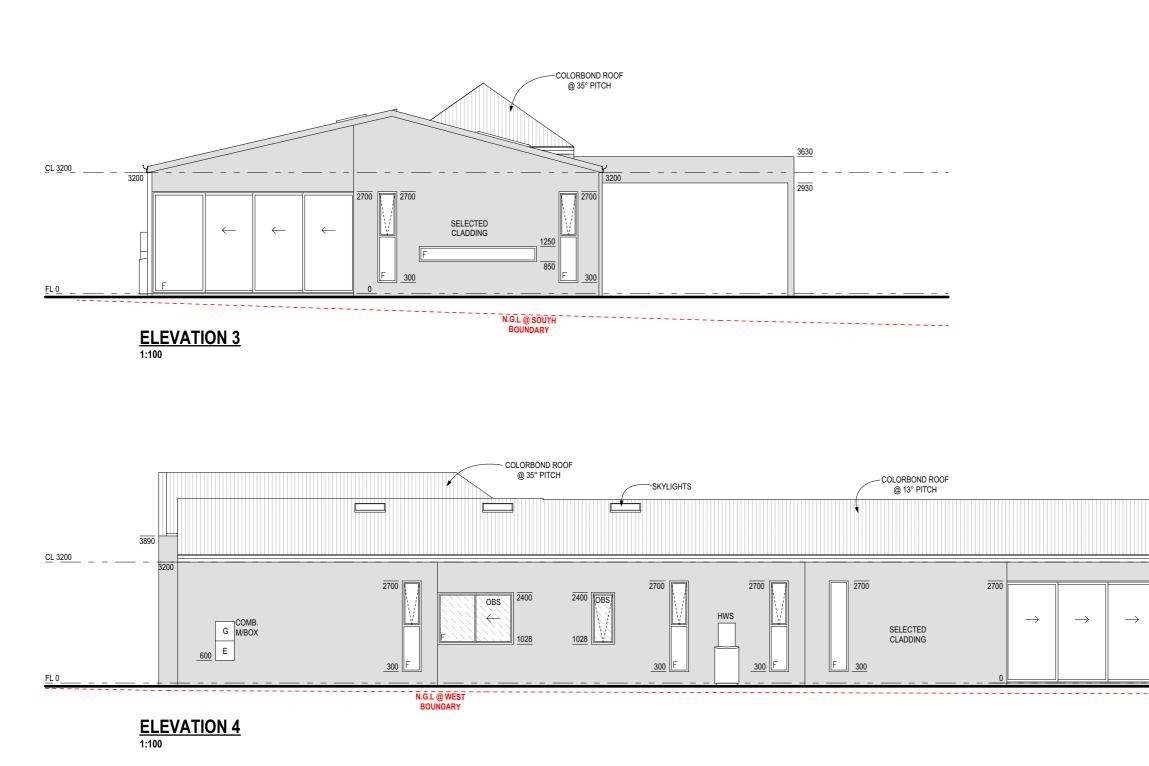
AREAS:		
	AREA (m²)	PERIMETER (m)
1. FLOOR PLAN	272.60	79.88
2. CARPORT	34.92	23.64
3. VERANDAH	10.13	15.92
4. ALFRESCO	29.81	21.84
5. TOTAL	347.45	91.52
6. ROOF	365.23	93.96

			PROPOSED RESIDENCE FOR:	VARIATIONS:	VARIATIONS CONT'D:	JOB NO: 230904-2
	These plans are and always	CLIENT(S):/_/	S. & B. HARDING	CONCEPT - 22/09/23		WIND RATING:
	shall remain the sole property of Concept A and must not be			DEVELOPMENT PLANS - 14/12/23		TBA
 LEGACY	given, lent, resold, hired out, copied or otherwise disposed of		ADDRESS	V03 - 21/12/23		CORROSION CLASS:
building building	without the written permission			V04 - 19/01/24		TBA
	of that company		LOT 40 NEW STREET	V05 - 22/01/24		ENGINEERS DETAIL:
			WILLIAMS			TBA
						SHEET NO:
	C Copyright 2022	WITNESS: / _ /	SHIRE OF WILLIAMS			1 OF 5

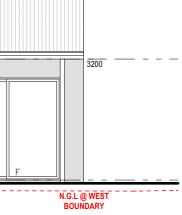



			PROPOSED RESIDENCE FOR:	VARIATIONS:	VARIATIONS CONT'D:	JOB NO: 230904-2
	These plans are and always	CLIENT(S):/ //	S. & B. HARDING	CONCEPT - 22/09/23		WIND RATING:
	shall remain the sole property of Concept A and must not be			DEVELOPMENT PLANS - 14/12/23		TBA
LEGACY	given, lent, resold, hired out, copied or otherwise disposed of		ADDRESS	V03 - 21/12/23		CORROSION CLASS:
building building	without the written permission			V04 - 19/01/24		TBA
	of that company		LOT 40 NEW STREET	V05 - 22/01/24		ENGINEERS DETAIL:
			WILLIAMS			TBA
		WITNESS: / /				SHEET NO:
	C Copyright 2022	1.1.1	SHIRE OF WILLIAMS			2 OF 5

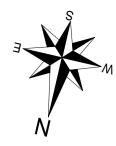




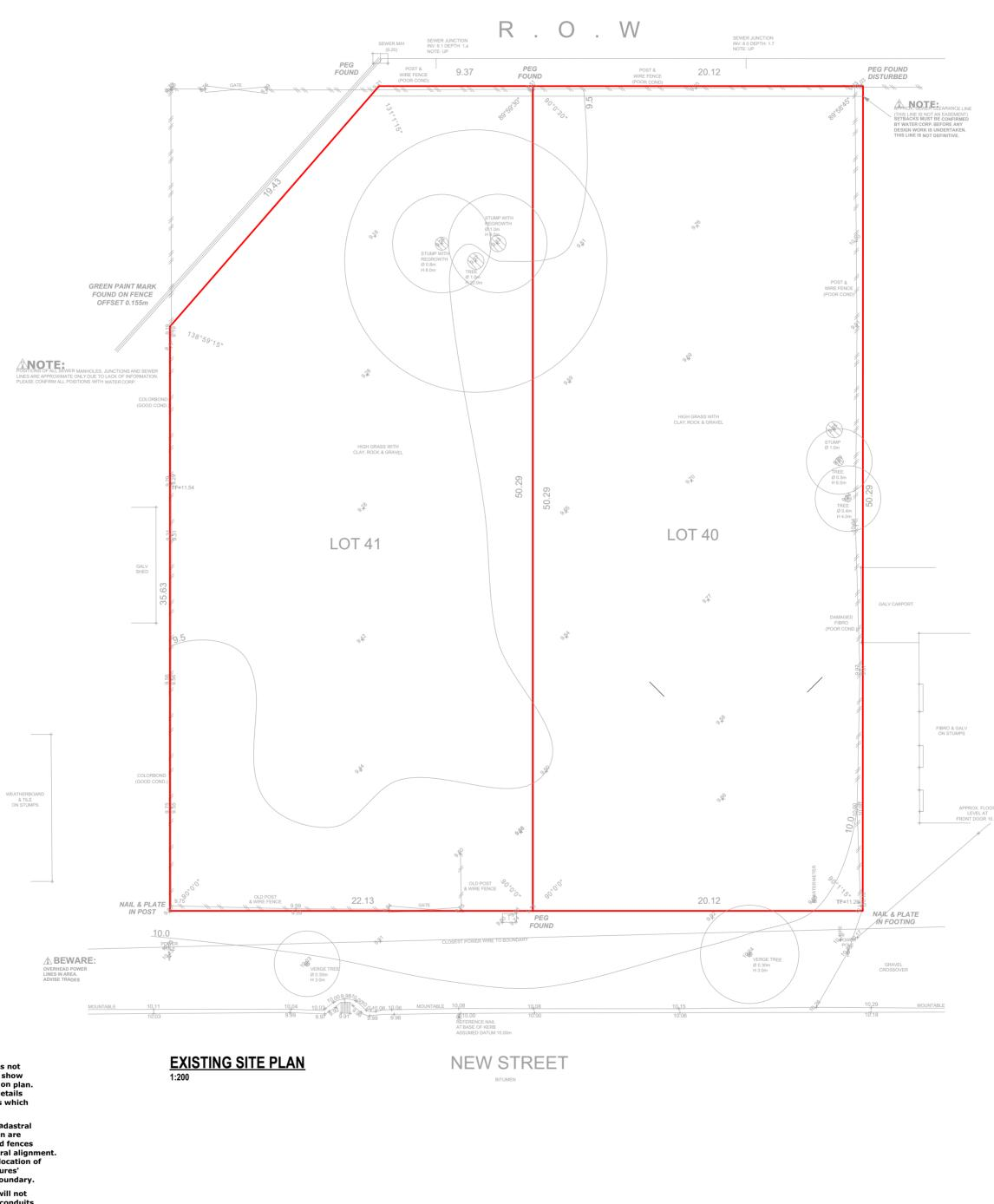
				VARIATIONS:	VARIATIONS CONT'D:	JOB NO: 230904-2
	These plans are and always	CLIENT(S):/ / /	S. & B. HARDING	CONCEPT - 22/09/23		WIND RATING:
	shall remain the sole property of Concept A and must not be			DEVELOPMENT PLANS - 14/12/23		TBA
LEGACY	given, lent, resold, hired out, copied or otherwise disposed of		ADDRESS	V03 - 21/12/23		CORROSION CLASS:
building building	without the written permission			V04 - 19/01/24		TBA
	of that company		LOT 40 NEW STREET	V05 - 22/01/24		ENGINEERS DETAIL:
BESPOKE HOMES			WILLIAMS			TBA
		WITNESS: / /				SHEET NO:
	C Copyright 2022		SHIRE OF WILLIAMS			3 OF 5







ANOTE: CHECK SHIRE RE: AMALGAMATION BEWARE COULD DELAY BUILDING LICENSE (AMALGAMATION PROCESS APPROX. 6-9 MONTHS)



0.019m

0.010m

LOT 41 MISCLOSE

LOT 40 MISCLOSE

DISCLAIMER:
Lot boundaries drawn on survey are
based on landgate plan only. Survey does not
include title search and as such may not show
easements or other interests not shown on plan.
Title should be checked to verify all lot details
and for any easements or other interests which
may affect building on the property. DISCLAIMER:
Survey does not include verification of cadastral
boundaries. All features and levels shown are
based on orientation to existing pegs and fences
only which may not be on correct cadastral alignment
Any designs based or dependent on the location of
existing features should have those features'
location verified in relation to the true boundary. DISCLAIMER:
Survey shows visible features only and will not

Survey shows visible features only and will not show locations of underground pipes or conduits for internal or mains the location of all inte should be confirmed

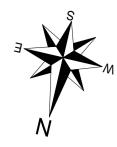
should be confirmed design work. /DISCLAIMER: Cottage & Engineerin responsibility for any the parcel or portion on this survey includi levels and features th date on this survey. A from information sup



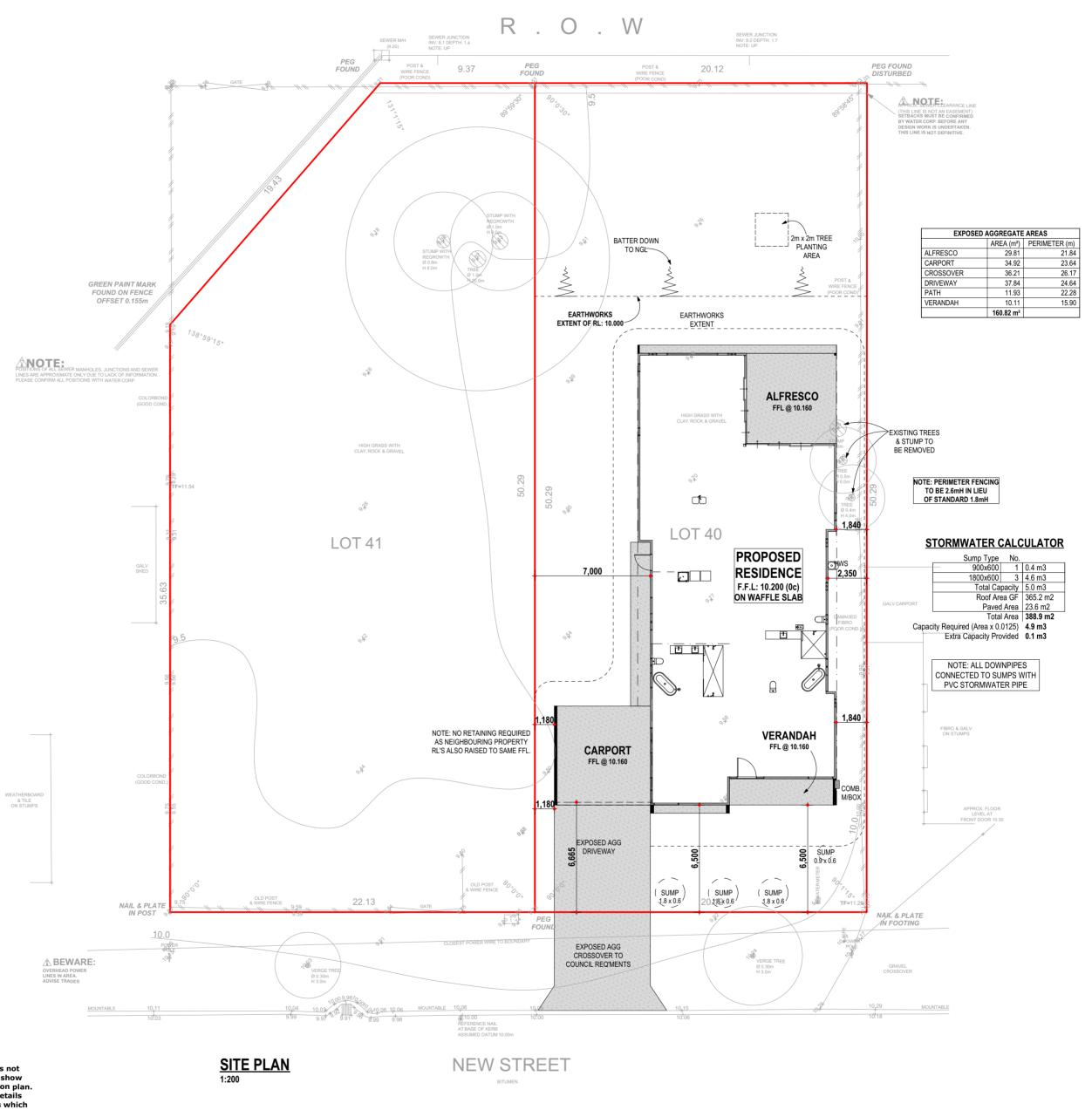
ins services. Verification of											_
internal and mains services								Title Ta	ble		
ed prior to finalisation of any							Lot	Volum	ne	Folio	
							40	152	5	689	
ering surveys accept no any physical on site changes to							41	152	5	690	
ion of the parcel of land shown luding any adjoining neighbours is that have occurred after the								Scale 1:	200		_
y. All Sewer details plotted supplied by Water Corporation.								0 2	4	6	8
87-89 Guthrie Street Osborne Park, WA 6017	JOB #	552590	GPS	Lat: -33.027490) Long: 116.8819	7ROADS	Bitumen	ELEC.	O/Head		
						KERBS	Mountable	COMMS.	Yes		
PO Box 1611 Osborne Park Business Centre WA 6917	ADDRESS	#18 & 20 New Street	LOT	Lot 40, 41 (Plan	2781)	FOOTPATH	Nil	WATER	Yes		
	SUBURB	Williams				SOIL	Sand, Gravel, Clay, Rock	GAS	Check Ali	nta	
SURVEYS P: (08) 9446 7361 E: perth@cottage.com.au	LGA	SHIRE OF WAROONA	AREA	1012,1019m VOL. S	See Tabl FOL. See Table	DRAINAGE	Poor	SEWER	Yes		
LICENSED SURVEYORS	DRAWN	J. Jee	DATE	22 Aug 23	SSA No	VEGETATION	Refer to Survey	COASTAL	No	(Approximate Confirm With S	

				VARIATIONS:	VARIATIONS CONT'D:	JOB NO: 230904-2
	These plans are and always	ADD	ADDRESS	CONCEPT - 22/09/23		WIND RATING:
	shall remain the sole property of Concept A and must not be			DEVELOPMENT PLANS - 14/12/23		TBA
LEGACY given, le copied or	given, lent, resold, hired out,			V03 - 21/12/23		CORROSION CLASS:
	copied or otherwise disposed of without the written permission			V04 - 19/01/24		TBA
	of that company		LOT 40 NEW STREET	V05 - 22/01/24		ENGINEERS DETAIL:
			WILLIAMS			TBA
						SHEET NO:
	C Copyright 2022	WINESS	SHIRE OF WILLIAMS			4 OF 5





ANOTE: CHECK SHIRE RE: AMALGAMATION BEWARE COULD DELAY BUILDING LICENSE (AMALGAMATION PROCESS APPROX. 6-9 MONTHS)



Title Table

Volume

1525

1525

Scale 1:200

2

COMMS. Yes

SEWER Yes

COASTAL No

ELEC.

WATER

GAS

4

O/Head

Check Alinta

Yes

0

Folio

689

690

(Approximate Only Confirm With Shire)

8

6

Lot

40

41

Bitumen

Nil

Poor

VEGETATION Refer to Survey

Mountable

Clay, Rock

Sand, Gravel,

KERBS

SOIL

FOOTPATH

LOT 40 MISCLOS 0.019m

0.010m

DISCLAIMER:

LOT 41 MISCLOS

Lot boundaries drawn on survey are
based on landgate plan only. Survey does not
include title search and as such may not show
easements or other interests not shown on plan.
Title should be checked to verify all lot details
and for any easements or other interests which
may affect building on the property.
Survey does not include verification of cadastral
boundaries. All features and levels shown are
based on orientation to existing pegs and fences
only which may not be on correct cadastral alignment.
Any designs based or dependent on the location of
existing features should have those features'
location verified in relation to the true boundary. DISCLAIMER:
Survey shows visible features only and will not
show locations of underground pipes or conduits
for internal or mains comises. Varification of

for internal or mains services. Verification of the location of all internal and mains services should be confirmed prior to finalisation of any

design work. DISCLAIMER: Cottage & Engineering surveys accept no responsibility for any physical on site changes to the parcel or portion of the parcel of land shown on this survey including any adjoining neighbours levels and features that have occurred after the date on this survey. All Sewer details plotted from information supplied by Water Corporation.



			PROPOSED RESIDENCE FOR:	VARIATIONS:	VARIATIONS CONT'D:	JOB NO: 230904-2
	These plans are and always	CLIENT(S):/_/	S. & B. HARDING	CONCEPT - 22/09/23		WIND RATING:
LEGACY	shall remain the sole property of Concept A and must not be given, lent, resold, hired out, copied or otherwise disposed of without the written permission			DEVELOPMENT PLANS - 14/12/23		TBA
		of		V03 - 21/12/23		CORROSION CLASS:
				V04 - 19/01/24		TBA
	of that company		LOT 40 NEW STREET	V05 - 22/01/24		ENGINEERS DETAIL:
			WILLIAMS			TBA
		WITNESS: / /				SHEET NO:
	C Copyright 2022		SHIRE OF WILLIAMS			5 OF 5

JOB #

LGA

552590

ADDRESS #18 & 20 New Street

SHIRE OF WAROONA

Williams

J. Jee

GPS

LOT

AREA

DATE

Lat: -33.027490 Long: 116.88197ROADS

1012, 1019mVOL. See TableFOL. See Table DRAINAGE

SSA No

Lot 40, 41 (Plan 2781)

22 Aug 23