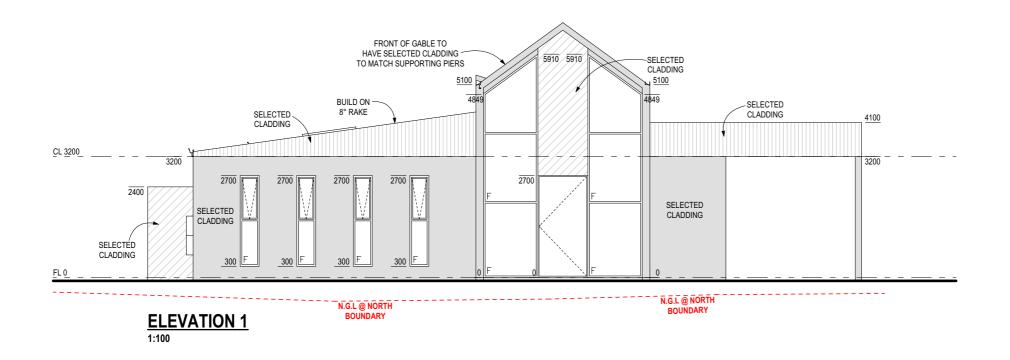
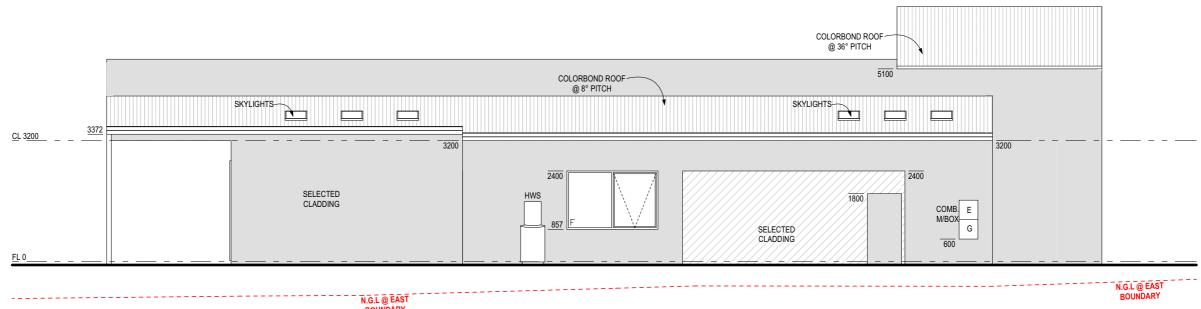


**SKETCH PLAN** 

			PROPOSED RESIDENCE FOR:	VARIATIONS:	VARIATIONS CONT'D:	<sup>ЈОВ NO:</sup> 230904-1
	These plans are and always	CLIENT(S):	S. & B HARDING	CONCEPT - 21/09/23		WIND RATING:
	shall remain the sole property of Concept A and must not be			DEVELOPMENT PLANS - 13/12/23		WIND RATING: TBA CORROSION CLASS: TBA ENGINEERS DETAIL: TBA
LEGACY building	given, lent, resold, hired out,		ADDRESS	V03- 21/12/23		CORROSION CLASS:
	copied or otherwise disposed of without the written permission			V04- 19/01/24		
	of that company		LOT 41 NEW STREET	V05 - 22/01/23		
			WILLIAMS			
		WITNESS:				SHEET NO:
	C Copyright 2022	WINESS.	SHIRE OF WILLIAMS			1 OF 5





ELEVATION 2 1:100

CLIENT(S):

These plans are and always shall remain the sole property of Concept A and must not be given, lent, resold, hired out, copied or otherwise disposed of without the written permission of that company

Copyright 2022

LEGACY

PROPOSED RESIDENCE FOR:

S. & B HARDING

CONCEPT - 21/09/23

ADDRESS

LOT 41 NEW STREET

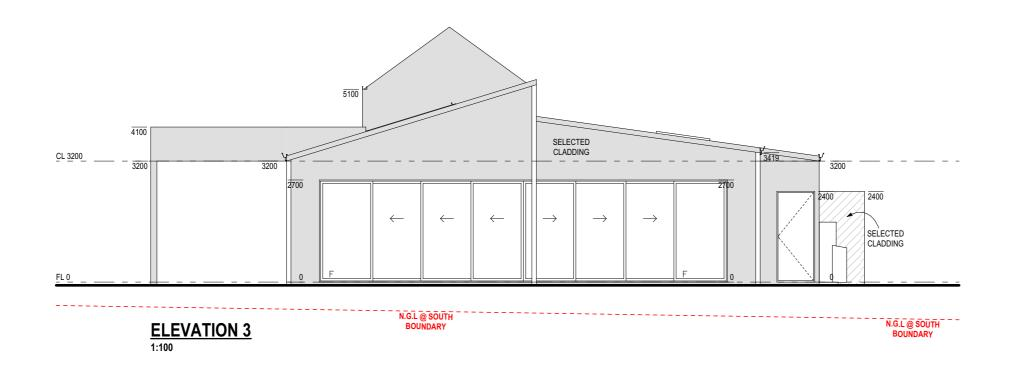
WILLIAMS

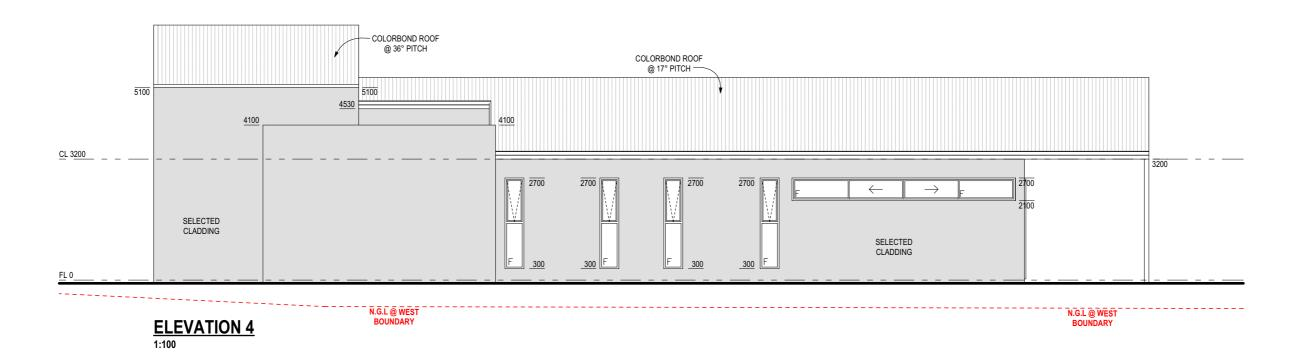
SHIRE OF WILLIAMS

VARIATIONS:

VARIATIONS CONT'D:

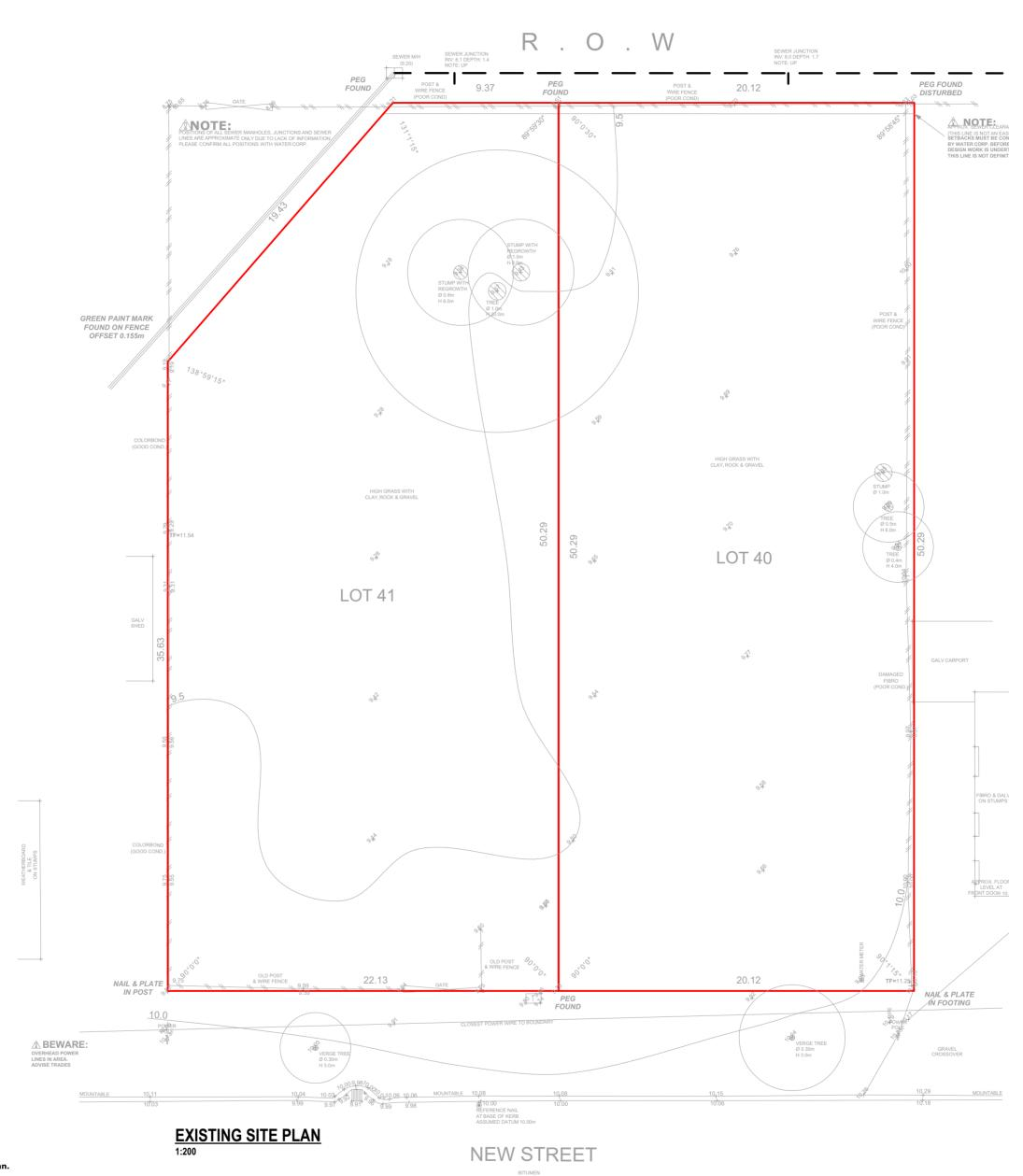
VIDENTIAL CONTENT C





			PROPOSED RESIDENCE FOR:	VARIATIONS:	VARIATIONS CONT'D:	JOB NO: 230904-1
	These plans are and always	CLIENT(S):	S. & B HARDING	CONCEPT - 21/09/23		WIND RATING:
- L - C A C \ (	shall remain the sole property of Concept A and must not be			DEVELOPMENT PLANS - 13/12/23		TBA
<b>   </b>   LEGACY	given, lent, resold, hired out,		ADDRESS	V03- 21/12/23		CORROSION CLASS:
<b>b</b> uilding	copied or otherwise disposed of without the written permission			V04- 19/01/24		TBA
	of that company		LOT 41 NEW STREET	V05 - 22/01/23		ENGINEERS DETAIL:
BESPOKE HOMES			WILLIAMS			TBA
		WITNESS: / /	l			SHEET NO:
	Copyright 2022	WIINESS:	SHIRE OF WILLIAMS	-		3 OF 5





LOT 41 MISCLOS 0.010m LOT 40 MISCLOS

0.019m

**⚠ISCLAIMER:**Lot boundaries drawn on survey are

based on landgate plan only. Survey does not include title search and as such may not show easements or other interests not shown on plan. Title should be checked to verify all lot details and for any easements or other interests which

and for any easements or other interests which may affect building on the property.

\*\*DISCLAIMER:\*\*

Survey does not include verification of cadastral boundaries. All features and levels shown are based on orientation to existing pegs and fences only which may not be on correct cadastral alignment. Any designs based or dependent on the location of existing features should have those features' location verified in relation to the true boundary.

\*\*DISCLAIMER:\*\*

Survey shows visible features only and will not show locations of underground pipes or conduits for internal or mains services. Verification of the location of all internal and mains services should be confirmed prior to finalisation of any

should be confirmed prior to finalisation of any

should be confirmed prior to initialisation of all, design work.

\*DISCLAIMER:

Cottage & Engineering surveys accept no responsibility for any physical on site changes to the parcel or portion of the parcel of land shown on this survey including any adjoining neighbours levels and features that have occurred after the date on this survey. All Sewer details plotted from information supplied by Water Corporation.



rs									Scale 1:	200		_
								(	2	4	6	8
	87-89 Guthrie Street Osborne Park, WA 6017	JOB#	552590	GPS	Lat: -33.027490	0 Long: 116.8819	7 <b>ROADS</b>	Bitumen	ELEC.	O/Head		
	,						KERBS	Mountable	COMMS.	Yes		
	PO Box 1611 Osborne Park	ADDRESS	#18 & 20 New Street	LOT	Lot 40, 41 (Plan	n 2781)	F00TPATH	Nil	WATER	Yes		
	Business Centre WA 6917	SUBURB	Williams				SOIL	Sand, Gravel, Clay, Rock	GAS	Check Al	inta	
	P: (08) 9446 7361	LGA	SHIRE OF WAROONA	AREA	1012, 1019m <b>∀0L.</b>	See Tabl <b>FOL.</b> See Table	DRAINAGE	Poor	SEWER	Yes		
	E: perth@cottage.com.au W: www.cottage.com.au	DRAWN	J. Jee	DATE	22 Aug 23	SSA No	VEGETATION	Refer to Survey	COASTAL	No	(Approximate O Confirm With Sh	

Volume

1525

1525

Folio


689

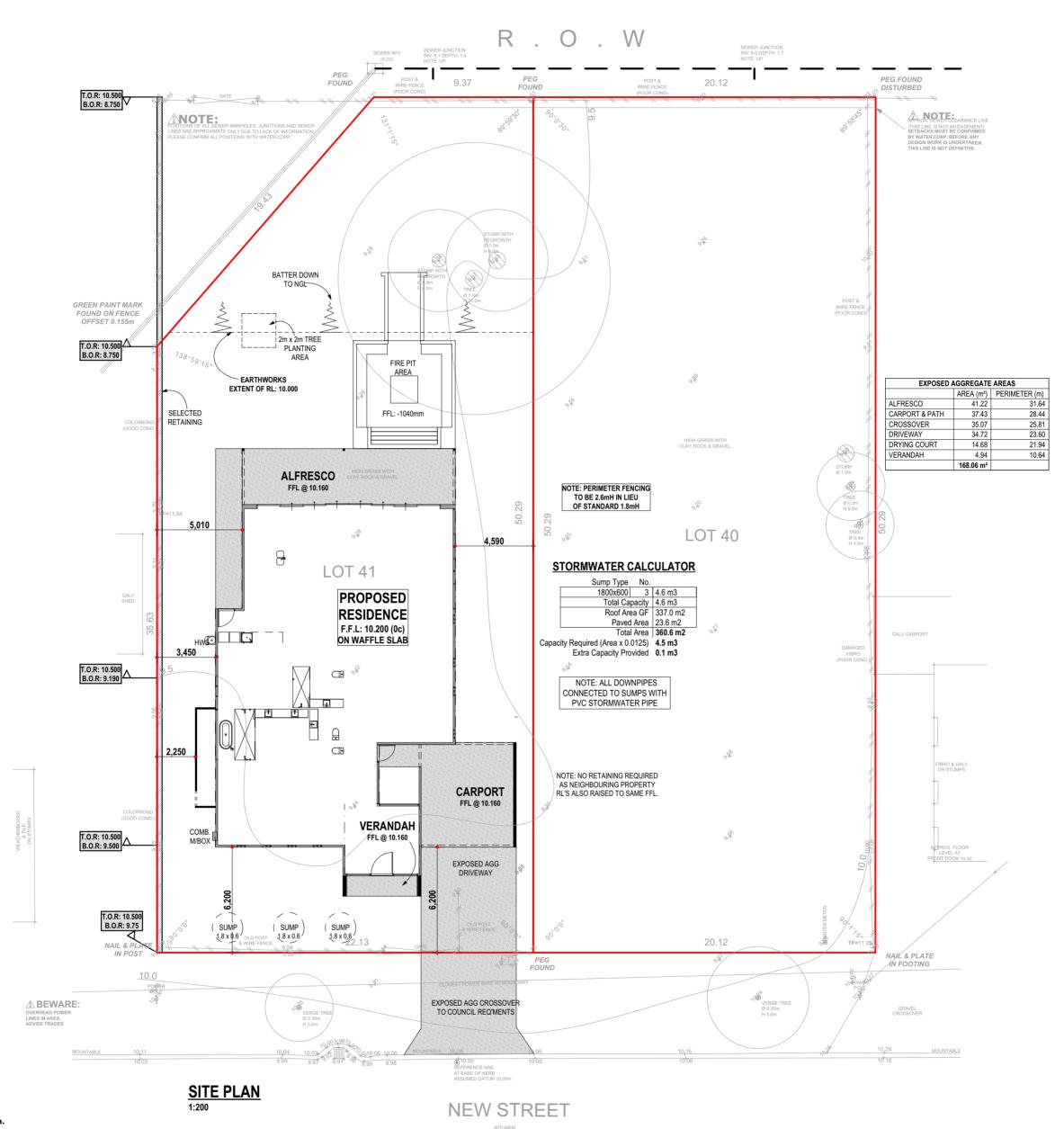
690

Lot

40 41

				VARIATIONS:	VARIATIONS CONT'D:	JOB NO: 230904-1
	These plans are and always	CLIENT(S):	S. & B HARDING	CONCEPT - 21/09/23		WIND RATING:
4 0 . 0 . /	shall remain the sole property of Concept A and must not be			DEVELOPMENT PLANS - 13/12/23		TBA
<b> </b>	given, lent, resold, hired out,		ADDRESS	V03- 21/12/23		CORROSION CLASS:
<b>b</b> uilding	copied or otherwise disposed of without the written permission			V04- 19/01/24		TBA
	of that company		LOT 41 NEW STREET	V05 - 22/01/23		ENGINEERS DETAIL:
			WILLIAMS			TBA
		WITNESS:				SHEET NO:
	C Copyright 2022	mineso.	SHIRE OF WILLIAMS			4 OF 5





Title Table

Volume

1525

1525

Scale 1:200

Folio

689

690

Lot

40

41

LOT 41 MISCLOS

<u>LOT 40 MISC</u>LOSI 0.019m

**⚠ISCLAIMER:**Lot boundaries drawn on survey are

Lot boundaries drawn on survey are based on landgate plan only. Survey does not include title search and as such may not show easements or other interests not shown on plan. Title should be checked to verify all lot details and for any easements or other interests which may affect building on the property. 

MISCLAIMER:

Survey does not include verification of cadastral boundaries. All features and levels shown are based on orientation to existing pegs and fences only which may not be on correct cadastral alignment. Any designs based or dependent on the location of existing features should have those features' location verified in relation to the true boundary. ADISCLAIMER:

show locations of underground pipes or conduits for internal or mains services. Verification of the location of all internal and mains services should be confirmed prior to finalisation of any design work.

DISCLAIMER:

Cottage & Engineering surveys accept no responsibility for any physical on site changes to the parcel or portion of the parcel of land shown on this survey including any adjoining neighbours levels and features that have occurred after the

date on this survey. All Sewer details plotted from information supplied by Water Corporation.
(OTTAGE
SURVEYS
SUKVEYS LICENSED SURVEYORS

								0 2	4	6	8
87-89 Guthrie Street Osborne Park, WA 6017	JOB#	552590	GPS	Lat: -33.02749	0 Long: 116.8819	7 <b>ROADS</b>	Bitumen	ELEC.	O/Head		
PO Box 1611						KERBS	Mountable	COMMS.	Yes		
Osborne Park	ADDRESS	#18 & 20 New Street	LOT	Lot 40, 41 (Pla	n 2781)	F00TPATH	Nil	WATER	Yes		
Business Centre WA 6917	SUBURB	Williams				SOIL	Sand, Gravel, Clay, Rock	GAS	Check Al	inta	
P: (08) 9446 7361	LGA	SHIRE OF WAROONA	AREA	1012, 1019m <b>∀0L.</b>	See Tabl <b>FOL.</b> See Tabl	DRAINAGE	Poor	SEWER	Yes		
E: perth@cottage.com.au W: www.cottage.com.au	DRAWN	J. Jee	DATE	22 Aug 23	SSA No	VEGETATION	Refer to Survey	COASTAL	No	(Approximate Confirm With	

		l		VARIATIONS:	VARIATIONS CONT'D:	JOB NO: 230904-1
	These plans are and always	CLIENT(S):	S. & B HARDING	CONCEPT - 21/09/23		WIND RATING:
4 . 5 0 4 0 7	shall remain the sole property of Concept A and must not be			DEVELOPMENT PLANS - 13/12/23		TBA
<b>  </b>   LEGACY	given, lent, resold, hired out,		ADDRESS	V03- 21/12/23		CORROSION CLASS:
<b>b</b> uilding	copied or otherwise disposed of without the written permission			V04- 19/01/24		TBA
	of that company		LOT 41 NEW STREET	V05 - 22/01/23		ENGINEERS DETAIL:
BESPOKE HOMES			WILLIAMS			TBA
		WITNESS:	l			SHEET NO:
	Copyright 2022		SHIRE OF WILLIAMS			5 OF 5